
# AP World History: Modern Bishop Grimes Summer Assignment

Hello,

As you get ready for AP World History: Modern, there are some things you need to do over the Summer to get ready for the class



- **#1- Buy the** Book: AMSCO Advanced Placement Edition, World History: Modern, 2020 Edition (AMSCO, for short)
- Should be purchased from <u>Perfection Learning</u> or <u>Amazon</u> (\$19.95). While a new copy of the book is preferred, a gently used copy (without writing, highlighting, etc...on the inside!) may be acceptable, as long as it is the 2020 edition. DO NOT BUY OLDER EDITIONS OF THE BOOK!!!

E-mail Mr. Andrews if you have any questions on this matter.

**#2**- Make sure you **join Google Classroom**: (see email from teacher)

I will send out an e-mail to all students and families during the Summer. Everyone should be joined by the first week of school.

## #3- Summer Assignment:

World Maps- complete and turn in on paper.

A basic understanding of World geography is essential for understanding World History. As such, it is important that you demonstrate a basic understanding of important elements of geography and geographic features from around the world. Use any and all atlases, maps, and internet resources to complete the assignment.

- -You will need to print out the maps, complete them on paper, and be ready to hand in on the first week of school.
- -Several sections have questions. Answer the questions on a separate sheet of paper or a Word document. Make sure to include which section each question is from. Answer in complete sentences!

This assignment is not short, so waiting until the last minute to start is a bad idea! Working on it in chunks, over time, will ensure that it is done both thoroughly and correctly.

I will provide additional information when I e-mail you over the Summer. <u>Parents/Guardians</u>- if you or your child has any questions, please feel free to e-mail me over the Summer. While I may not check my e-mail every single day, I will certainly be checking it on a regular basis and am happy to answer any questions or clarify anything.

Looking forward to seeing you in class next year! Have a great summer,

Mr. Andrews

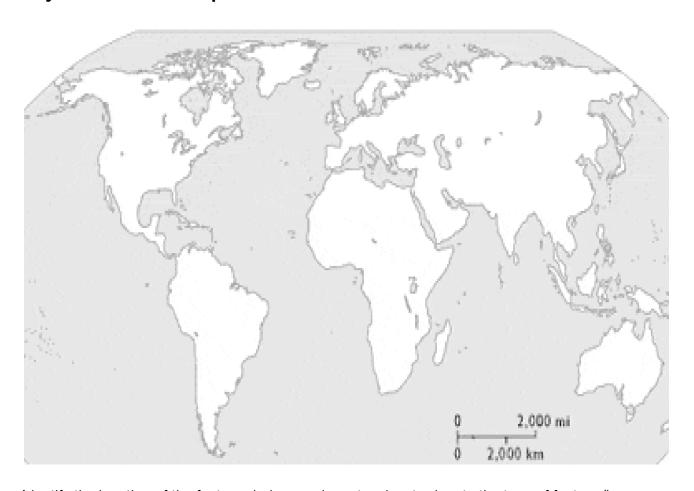
## **AP World History Summer Assignment: Map Activities**

This portion of the assignment will enhance your familiarity with geographic location and will be referenced to all year in the AP World course.

- 1. Familiarize yourself with the AP World Regions Map
- 2. Complete each of the regions maps activities:

  Africa and Southwest Asia, Europe, South and Southeast Asia, Central America, the
  Caribbean and South America and East Asia.

# **Physical Features Map**



Identify the location of the features below, and create a key to denote the type of feature (ie. mountains, plateau, river, desert, etc.). You may use colors or symbols to represent them.

Nile River Mediterranean SeaSahara DesertDeccan Plateau Himalaya
Mountains
Tigris and Euphrates Rivers Indian Ocean Gobi DesertTibetan Plateau
Hindu Kush Mountains Indus River Yangtze RiverTaklamakan Desert
Red Sea
Andes MountainsAmazon River Yellow River (Huang He)Strait of Gibraltar
Black SeaPyrenees MountainsGanges River Danube River Bosporus
Strait
Persian GulfKunlun Shan Mountains

# **AP World Regions Map**

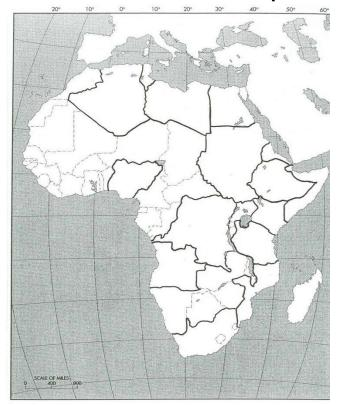


North Africa	West Africa	East Africa	Equatorial Africa
Southern Afr.	Middle East	East Asia	Southeast Asia
Latin America	South Asia	☐ Europe	

Look at an Atlas/the AP world regions map and fill in the above regions. In the boxes above come up with a symbols that will represent the region. Ex: North America

Use this map to help you identify the AP Regions on the subsequent maps.

## **Africa and Southwest Asia Map**



Directions: Outline the location/place of the following from Period I (to 600 B.C.E) then answer the questions that follow.

### Africa

- Nile River Valley (Egyptian and
- Nubian Civilizations)
- Origins and spread of the Bantu (bantu migration)

Use the following link to help you, or Google "bantu migration" http://gossamerstrands.com/Hist100/100images/000f2413.jpg

### **Southwest Asia**

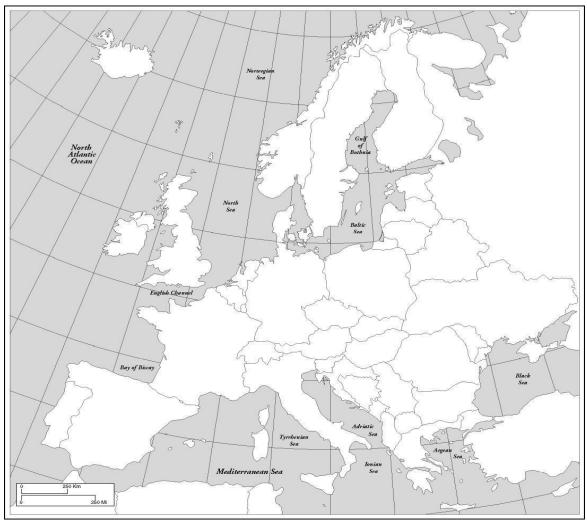
- Mesopotamia
- Hittite Kingdom

#### Questions

- 1. Why do think the Bantu migrated southward rather than northward?
- 2. What role does geography play in the development of civilization?

Ple d (lab

ase <b>color</b> the AP regions <b>for Africa and Southwest Asia</b> using the map included beled "AP World Regions Map") and create a key:									



Produced by the Cartographic Research Lab University of Alabama

**Directions:** Outline/label the location of the following from Period II (600 B.C.E to 600 C.E) then answer the questions that follow.

- Greek City States
- ~Athens
- ~Sparta
- Region of Macedonia
- Roman Empire
- Mediterranean Sea
- Bosporus Strait
- Black Sea

Western Eurog

### Questions

- 1. What do you think is the likely impact of the Mediterranean on European civilizations?
- 2. Why might a city on the Bosporus Strait become a center of trade?
- 3. Which geographic features might have kept the Greek city states from uniting?

Please **color** each of the following regions a different color: Western Europe and Eastern Europe

Easter

## **India Map**

**Directions:** Outline/label the location of the following then answer the questions that follow

#### **South Asia**

- **1 Indus River**
- **6** Ganges River
- 8 Himalayan Mountains
- **6** Hindu Kush Mountains
- 6 Khyber pass
- 1 Indus Valley Civilization
- Oraw an arrow representing the migration of the Aryans (Indo-Europeans) into South Asia. Use the following link to help you or Google "Aryan migration" http://brian.hoffert.faculty.noctrl.edu/REL315/AryanMigrationMap.html

## Question

Identify one geographic feature in South Asia and explain how it may have impacted the development of South Asia.



# **South East Asia Map**

**Directions:** Label the map of South East Asia with the following Modern Day countries in Southeast Asia.

## **Southeast Asia**

- Thailand
- Laos
- Cambodia
- Malaysia
- Indonesia
- Vietnam
- Burma
- Philippines
- 8 Papua New Guinea



# Central America, the Caribbean, and South America Map

## Latin America



This is a royalty free image that can be used for your personal, corporate or education projects. It can not be resold or freely distributed, if you need an editable PowerPoint or Adobe Illustrator version of this map please visit www.bjdesign.com or www.mapsfordesign.com.

This text can be cropped off. © Copyright Bruce Jones Design linc. 2011

**Directions:** Outline the location/place of the following from then answer the questions that follow.

- □□The Olmec Civilization
- □□The Mayan Civilization
- □□The Pacific Ocean
- □□The Atlantic Ocean

#### Questions:

- Why will Central America and the Caribbean have no contact
- with the Afro-Eurasian world?
- 2. How, do you think, this will affect the development of civilization in the Americas?

#### Directions:

Outline the location/place of the following then answer the questions that follow.

- □□The Andes Mountains
- □□Incan Civilization

#### Questions:

- What geographic features dominate the continent of South America?
- 2. How did the geography of western South America pose problems for the Inca Empire?
- 3. How do you think the Incas responded to these geographic challenges?

# **China Map**



**Directions:** Outline the location/place of the following then answer the questions that follow.

- Huang He River
- · Yangtze River
- Pacific Ocean
- · Himalayan Mountains
- · Tian Shan Mountains
- · Gobi Desert
- Shang Dynasty

## **Questions:**

- 1. Given its location, how much contact will East Asia have with other civilizations in Period I (to 600 B.C.E)? Why?
- 2. Where and why, do you think, most East Asians will settle?